

मिसिल संख्या: LPCR/F17/0001/2023/LPC/D- 205

दिनांक: 15/12/2023

सेवा मे.

The President

Sector 8B, Zone P-II Landowners Association, A-8, Pachwati, Azadpur, Delhi-110033.

- विषय: Inviting views & concerns with reference to Draft '60:40 Sector land Distribution Plan (SLDP)' - three options reg.
- संदर्भ: LPCR/F17/0001/2023/LPC/-O/o DD(LAND POOLING)/28, dated 02.11.2023 (copy enclosed)

महोदय / महोदया,

This is in continuation to the above referred letter dated 02.11.2023 on the above cited subject. DDA has prepared tentative '60:40 Sector Land Distribution Plan (SLDP)' along with suggestive road network for sector 8(b) of Zone P-II for your perusal with following options:

Option-1: The draft '60:40 Sector land Distribution Plan (SLDP)' has been prepared for the land which has been pooled (contiguous) and is part of Consortium, as a single entity through valid updated "consortium agreement" (yet to be received). The area of the land forming part of consortium is 38.73 ha. (approx.). copy enclosed as Annexure-1.

Whereas, the land parcels although pooled but not part of consortium will be treated equivalent to un-pooled land parcels and may be considered under the Clause-5(VII) of the 'Land Pooling Regulation, 2018'.

The minimum acquisition as may be required for efficient planning and ensuring Zonal connectivity in this option is 3.4363 ha. (approx.) The cost of acquisition is to be borne by the DEs/Consortium.

Option-2: The draft '60:40 Sector land Distribution Plan (SLDP)' has been prepared for all the Pooled Land (assuming all the pooled land is verified) within the Sector, whether it is part of consortium or not. The area of the pooled land is 44.75 (approx.). copy enclosed as Annexure-2.

Whereas, Clause-5(VII) of the 'Land Pooling Regulation, 2018' shall apply for all the unpooled land parcels.

The minimum acquisition as may be required for efficient planning and ensuring Zonal connectivity in this option is 7.6707 ha. (approx.). The cost of acquisition is to be borne by the DEs/Consortium.

Option-3: The draft '60:40 Sector land Distribution Plan (SLDP)' has also been prepared as an option for the complete Poolable Land of the sector. The area of the poolable land is 48.79 ha. (approx.). copy enclosed as Annexure-3.



The minimum acquisition as may be required for efficient planning and ensuring Zonal connectivity in this option is **10.06 ha**. (approx.) The cost of acquisition is to be borne by the DEs/Consortium.

The above options are being shared with consortium for their preliminary comments/observation. Hence, following is sought on part of consortium:

- (i) The consortium may give their views and concerns with reference to the 60:40 Sector land Distribution Plan (SLDP) after due consultation with consortium members / participants land owners.
- (ii) The consortium may also give their acceptability on any one of the options as they shall have to bear the cost of land acquisition as per Clause-19.2(vi) of the 'Land Policy,2018'.

This issues with the approval of the Competent Authority.


संलग्नकः ऊपरोक्तअनुसार

Dy. Director (Plg.) Land Pooling

<u> प्रतिलिपि / copy to:</u>

- OSD to Vice Chairman & Commissioner (Land Pooling) DDA, Vikas Sadan, INA, New Delhi-23.
- 2) Pr. Commissioner, Land Pooling, DDA, Vikas Sadan, INA, New Delhi-23.
- 3) PS to Commissioner (Plg.) DDA, 5th Floor, Vikas Minar, I.P. Estate, New Delhi-02.
- 4) Dy. Director (Revenue) Land Pooling, DDA, O/o Commissioner Land Pooling Cell, Pitampura, Delhi-88 with the request to place the letter (along with plans) in Web-Portal and copy in the notice board of Pitampura office.

6 .



----- X -----





CH-No -075254/31 LPCR/F17/0004/2022/LPC/-0/0 DD(LAND POOLING) 0+ - 07-.

1/2837/2023

DELHI DEVELOPMENT AUTHORITY OFFICE OF THE COMMISSIONER (LAND POOLING) OPPOSITE TV TOWER, PITAMPURA DELHI-110088

LPCR/F17/0001/2023/LPC/-O/o DD(LAND POOLING) 28 Dated : 02/11/2023

То

The President Sector 8B Zone P-II LANDOWNERS ASSOCIATION A-8, Pachwati, Azadpur Delhi-110033

Sub:- Submission of Registered Consortium Agreement, Sector 8B, Zone P-II, Delhi (Name- Sector 8B Zone P-II Land Owners Association)

Sir

In continuation of this office letter no. LPCR/F17/0001/2023/LPC/-O/o DD(LAND POOLING)/96 dated 27.02.2023, I am directed to convey you that your consortium is being recognized for sector- 8B of P-II Zone under land policy,2018 and it is further directed that for the further development and initiating detail planning of the sector, you have to submit the implementation plan along with contract agreement (DE agreement) and other details as mentioned in clause 6(VIII) and 6(IX) of the land pooling regulations, 2018 along with the requisite fee.

2. Also noted that there may be a possibility of compulsory Land acquisition while planning of sector on your contiguous land parcels as per clause 7(i) of Land pooling regulations, 2018, . In this regard, clause 19.3 (Xiii) of land policy,2018 would be applicable for bearing the cost of acquisition of land acquired by DDA as per law for the public purpose of ensuring the planned development of infrastructure in sector 8B of P-II zone.

(Dr. Vikram Singhal) (Director/Land Pooling)

LPCR/F17/0001/2023/LPC/-O/o DD(LAND POOLING) Copy for kind information please:-

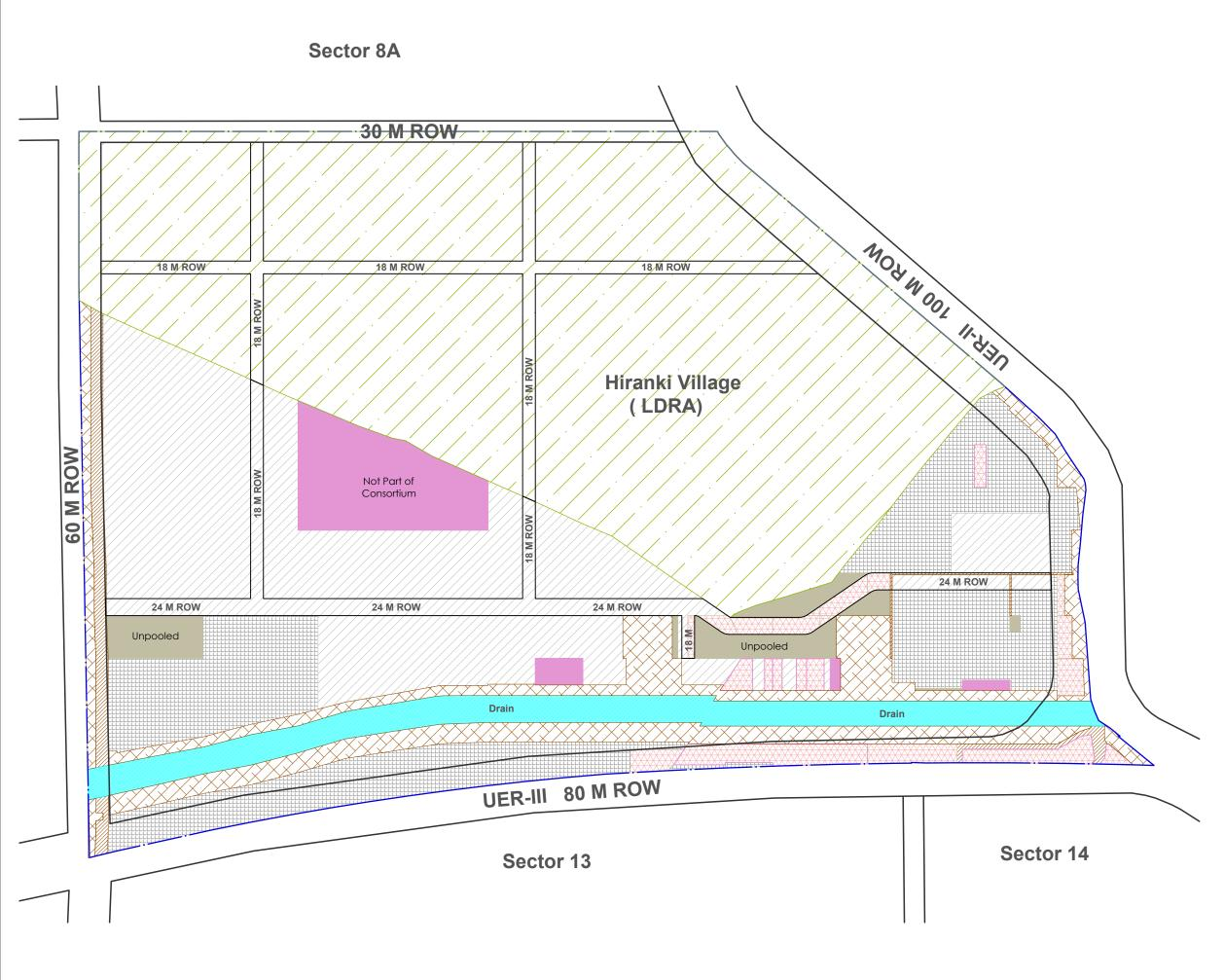
Dated :

- 1. OSD to Vice Chairman & Commissioner, DDA-.
- 2. Pr. Commissioner, Land Pooling.
- 2. Commissioner, Planning.

4. Guard File.

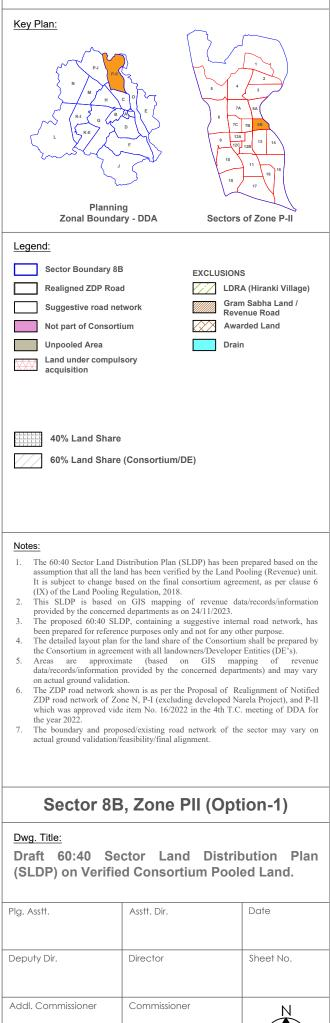
(Dr. Vikram Singhal) (Director/Land Pooling)

| Sector Area | 119 | Ha. |
|---------------------------------|-------|-----|
| Verified Consortium Pooled Land | 38.73 | Ha. |

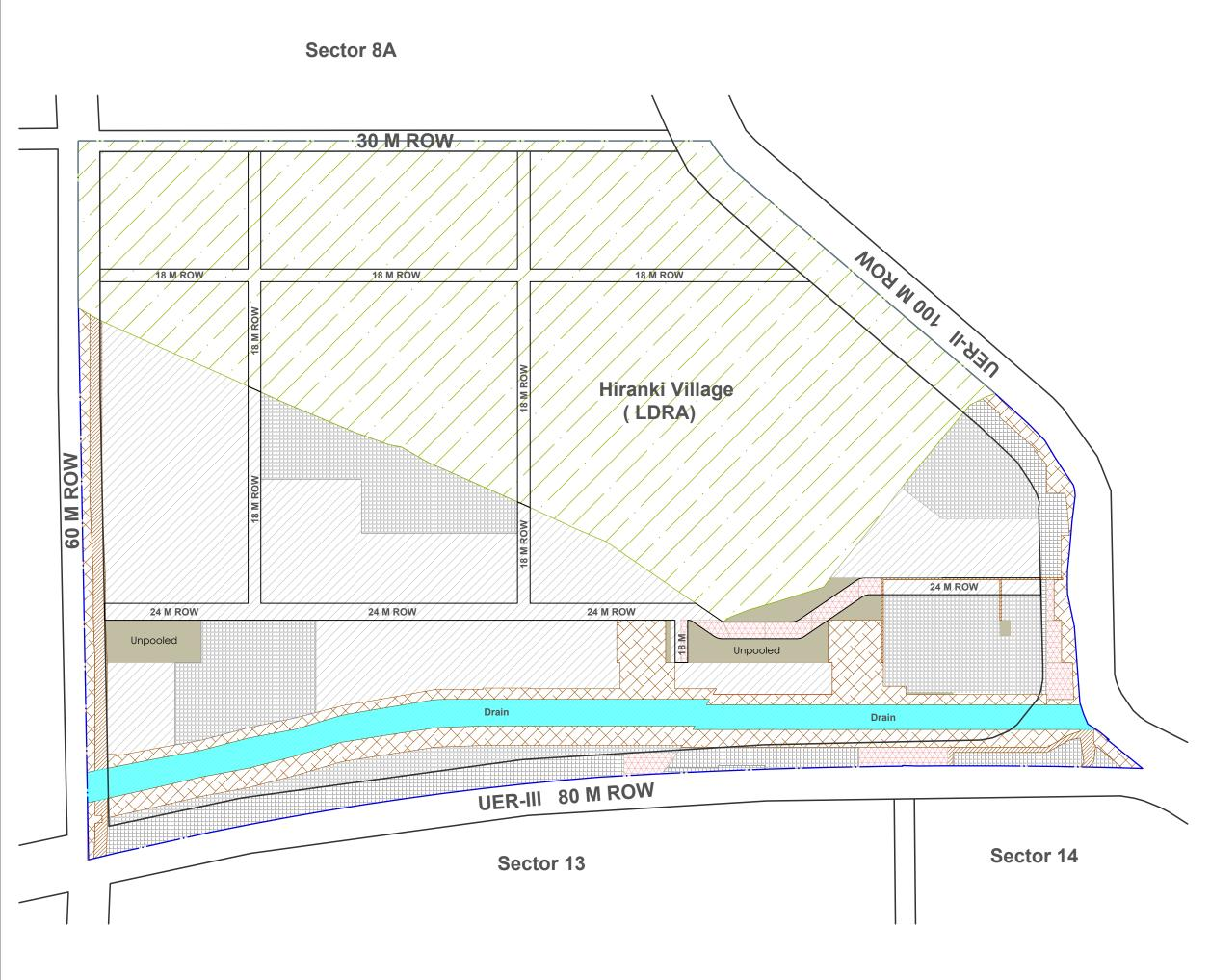


| 70 | 38% |
|----|-----|

DELHI DEVELOPMENT AUTHORITY (Land Pooling Cell, Planning Department)

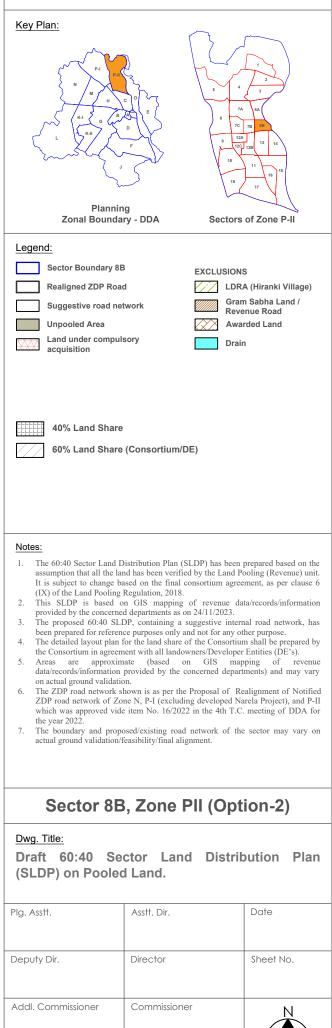


| Sector Area | 119 | Ha. |
|--------------------------------|-------|-----|
| Pooled Land through web portal | 44.75 | Ha. |





DELHI DEVELOPMENT AUTHORITY (Land Pooling Cell, Planning Department)



| Sector Area | 119 | Ha. |
|--------------------|-------|-----|
| Poolable Land Area | 48.79 | Ha. |

